

India Meteorological Department (Ministry of Earth Sciences)

HOURLY UPDATE ON VERY SEVERE CYCLONIC STORM 'YAAS'

BULLETIN NO. 02

DATE: 25-05-2021 TIME OF ISSUE: 2245 HRS IST

DATE/TIME (IST) OF	BASED ON 25-05-2021 (2130 HRS IST)					
OBSERVATION						
LOCATION	THE VERY SEVERE CYCLONIC STORM 'YAAS' (PRONOUNCED					
LATITUDE/LONGITUDE	AS 'YASS') LAY CENTRED AT 2130 HRS IST OF THE 25 TH MAY					
	2021 OVER NORTHWEST BAY OF BENGAL NEAR LATITUDE					
	19.9°N AND LONGITUDE 87.8°E, ABOUT 130 KM EAST-					
	SOUTHEAST OF PARADIP, 200 KM SOUTH-SOUTHEAST OF					
	BALASORE , 190 KM SOUTH-SOUTHEAST OF DIGHA AND 200					
	KM SOUTH OF SAGAR ISLANDS.					
CURRENT INTENSITY	125-135 KMPH GUSTING TO 150 KMPH					
NEAR CENTRE						
PAST MOVEMENT	MOVED NORTH-NORTHWESTWARDS WITH A SPEED OF 13					
	KMPH DURING PAST 06 HOURS.					
FORECAST MOVEMENT	IT IS LIKELY TO MOVE NORTH-NORTHWESTWARDS,					
AND INTENSITY	INTENSIFY FURTHER AND REACH NEAR NORTH ODISHA					
	COAST CLOSE TO DHAMRA PORT BY THE EARLY MORNING OF					
	WEDNESDAY, THE 26TH MAY. IT IS VERY LIKELY TO CROSS					
	NORTH ODISHA-WEST BENGAL COASTS BETWEEN PARADIP					
	AND SAGAR ISLANDS CLOSE TO NORTH OF DHAMRA AND					
	SOUTH OF BALASORE, DURING NOON OF WEDNESDAY, THE					
	26TH MAY AS A VERY SEVERE CYCLONIC STORM.					
FOREOACT DAINEALL	ODISHA: LIGHT TO MODERATE RAINFALL AT MANY PLACES WITH HEAVY TO VERY HEAVY RAINFALL AND EXTREMELY					
FORECAST RAINFALL	HEAVY RAINFALL (≥ 20 CM) IN JAGATSINGHPUR,					
	KENDRAPARA, BHADRAK, BALASORE DISTRICTS, HEAVY TO					
	VERY HEAVY RAINFALL OVER PURI, KHURDA, CUTTACK,					
	JAJPUR, MAYURBHANJ AND HEAVY OVER GANJAM,					
	DHENKANAL, KEONJHARGARH DISTRICTS ON 25 TH , HEAVY TO					
	VERY HEAVY RAINS AT A FEW PLACES WITH EXTREMELY HEAVY FALLS AT ISOLATED PLACES IN JAGATSINGHPUR.					
	KENDRAPARA, JAJPUR, BHADRAK, BALASORE, MAYURBHANJ,					
	CUTTACK, DHENKANAL, KEONJHARGARH AND HEAVY FALLS					
	AT ISOLATED PLACES IN PURI, KHURDA, ANGUL, DEOGARH,					
	SUNDERGARH ON 26 TH MAY.					
	WEST BENGAL: LIGHT TO MODERATE RAINFALL AT MOST					
	PLACES WITH HEAVY TO VERY HEAVY RAINFALL OVER					
	MEDINIPUR, SOUTH 24 PARGANAS AND HEAVY RAINFALL AT					
	ISOLATED PLACES IN HOWRAH, HOOGHLY, KOLKATA & NORTH 24 PARGANAS DISTRICTS ON 25 TH , EXTREMELY HEAVY					
	24 PARGANAS DISTRICTS ON 25 , EXTREMELY HEAVY					

RAINFALL AT ISOLATED PLACES OVER MEDINIPUR AND HEAVY TO VERY HEAVY RAINFALL AT ISOLATED PLACES OVER JHARGRAM, BANKURA, SOUTH 24 PARGANAS AND HEAVY FALLS AT ISOLATED PLACES OVER PURULIA, NADIA, MURSHIDABAD, EAST BARDHAMAN, HOWRAH, HOOGHLY, KOLKATA, NORTH 24 PARGANAS, HALDIA, DARJEELING, KALIMPONG DISTRICTS ON 26TH MAY..

JHARKHAND: LIGHT TO MODERATE RAINFALL AT MOST PLACES WITH HEAVY RAINFALL AT ISOLATED PLACES ON 25TH MAY, HEAVY TO VERY HEAVY RAINFALL AND **EXTREMELY HEAVY FALLS** AT ISOLATED PLACES ON 26TH & 27TH MAY.

FORECAST WIND SPEED (KMPH)

GALE WINDS SPEED REACHING 115-125 KMPH GUSTING TO 140 KMPH IS PREVAILING OVER MAJOR PARTS OF NORTH BAY OF BENGAL & ADJOINING CENTRAL BAY OF BENGAL AND WOULD INCREASE GRADUALLY BECOMING 155-165 GUSTING TO 180 KMPH FROM 26TH MAY EARLY MORNING.

SQUALLY WIND SPEED REACHING 60-70 KMPH GUSTING 80 KMPH IS PREVAILING OVER NORTH BAY OF BENGAL AND ALONG AND OFF NORTH ANDHRA PRADESH-ODISHA-WEST BENGAL-BANGLADESH COASTS. IT WOULD **FURTHER** INCREASE BECOMING 75-85 KMPH GUSTING TO 95 KMPH OVER NORTHWEST BAY OF BENGAL AND ALONG & OFF NORTH ODISHA AND ADJOINING WEST BENGAL COASTS INCLUDING JAGATSINGHPUR, KENDRAPARA, PURI, BHADRAK, BALASORE OF ODISHA AND EAST MEDINIPUR, SOUTH 24 PARGANAS, KOLKATA DISTRICTS OF WEST BENGAL FROM TONIGHT. SQUALLY WIND SPEED REACHING 50-60 KMPH GUSTING 70 KMPH WOULD PREVAIL OVER GANJAM, KHURDA, CUTTACK, JAJPUR & MAYURBHANJ DISTRICTS OF ODISHA AND HOWRAH, HOOGHLY, NORTH 24 PARGANAS DISTRICTS OF WEST BENGAL FROM 26TH MORNING.

IT WOULD FURTHER INCREASE BECOMING GALE WIND SPEED 155-165 KMPH GUSTING TO 185 KMPH OVER NORTHWEST BAY OF BENGAL AND ALONG & OFF NORTH ODISHA AND BENGAL ADJOINING WEST COASTS INCLUDING JAGATSINGHPUR, KENDRAPARA, BHADRAK, FROM EARLY MORNING OF 26TH MAY AND WILL EXTEND TO BALASORE DISTRICT OF ODISHA FROM THE FORENOON OF 26TH MAY, 120-130 KMPH GUSTING TO 145 KMPH OVER MAYURBHANJ DISTRICT OF ODISHA FROM EARLY MORNING OF 26TH MAY. GALE WIND SPEED REACHING 80-90 KMPH GUSTING TO 100 KMPH WOULD PREVAIL OVER PURI, CUTTACK, KHURDA, JAJPUR AND NAYAGARH DISTRICTS OF ODISHA DURING SAME PERIOD. THE WIND SPEED REACHING 60-80 KMPH GUSTING TO 90 KMPH WOULD PREVAIL ALONG AND OFF GANJAM AND REMAINING INTERIOR DISTRICTS OF NORTH ODISHA DURING THE SAME PERIOD.

SQUALLY WIND SPEED REACHING 60-80 KMPH GUSTING TO 90 KMPH WOULD PREVAIL OVER GANJAM, DHENKANAL AND KEONJHAR DISTRICTS OF ODISHA AND BANKURA, PURULIA, HOWRAH, HOOGHLY, NADIA & BURDHAMAN DISTRICTS OF WET BENGAL FROM 26TH EARLY HOURS. SQUALLY WIND SPEED REACHING 50-60 KMPH GUSTING TO 70 KMPH WOULD PREVAIL OVER ANGUL, DEOGARH & SUNDERGARH DISTRICTS OF ODISHA, BIRBHUM & MURSHIDABAD DISTRICTS OF WEST BENGAL AND SRIKAKULAM, VIJAYANAGARAM & VISHAKHAPATNAM DISTRICTS OF ANDHRA PRADESH DURING

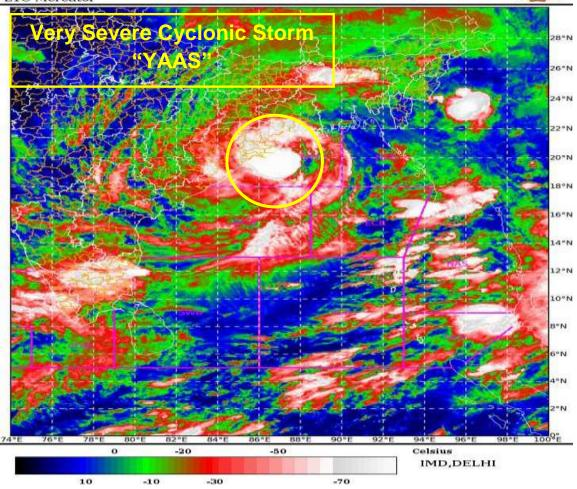
	SAME PERIOD. 40-50 KMPH GUSTING 60 KMPH IS VERY LIKELY TO PREVAIL OVER SOUTH JHARKHAND FROM 26 TH FORENOON AND INCREASE GRADUALLY BECOMING 90-120 KMPH GUSTING TO 130 KMPH OVER SOUTHEAST JHARKHAND AND 70-80 KMPH GUSTING TO 90 KMPH OVER SOUTHWEST JHARKHAND DURING 26 TH EVENING / NIGHT. SQUALLY WIND SPEED REACHING 50-60 KMPH GUSTING TO 70 KMPH WOULD PREVAIL OVER KENDRAPARA, BHADRAK, BALASORE, KEONJHARGARH, MAYURBHANJ, DEOGARH, SUNDERGARH DISTRICTS OF ODISHA AND WEST MEDINIPUR, JHARGRAM, BANKURA, PURULIA DISTRICTS OF WEST BENGAL ON 27 TH .				
FORECAST STORM	TIDAL WAVES OF HEIGHT 2-4 METERS ABOVE ASTRONOMICAL				
SURGE	TIDE ARE LIKELY TO INUNDATE LOW LYING AREAS OF				
	BALASORE, BHADRAK AND ABOUT 2 METERS ABOVE ASTRONOMICAL TIDE ARE LIKELY TO INUNDATE LOW LYING				
	AREAS OF MEDINIPUR, SOUTH 24 PARGANAS, KENDRAPARA &				
	JAGATSINGHPUR DISTRICTS AROUND THE TIME OF LANDFALL.				
REALISED WEATHER	WIND REPORTED AT 2030 HOURS IST OF 25.05.2021 IN KMPH:				
	65-75 KMPH GUSTING To 85 KMPH PREVAILS ALONG AND OFF				
	NORTH ODISHA COAST.				
	PARADIP- 28, BHUBANESHWAR-28, BALASORE-18, GOPALPUR-				
	18, PURI-18 AND CHANDBALI-18. RAINFALL IN CM (REPORTED DURING 0830 HOURS IST OF				
	25.05.2021 TO 2030 HOURS IST OF 25.05.2021):				
	ODISHA:- CHANDABALI- 6.3, PARADIP-5.2, BHUBANESHWAR-1.3				
	AND PURI-1.1.				
	WEST BENGAL: DIGHA-1.5.				

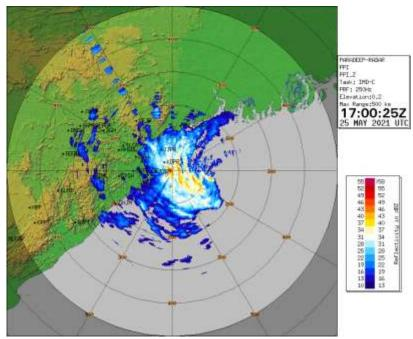
SAT : INSAT-3D IMG

25-05-2021/(1630 to 1656) GMT IMG_TIR1_TEMP 10.8 um 25-05-2021/(2200 to 2226) IST



L1C Mercator

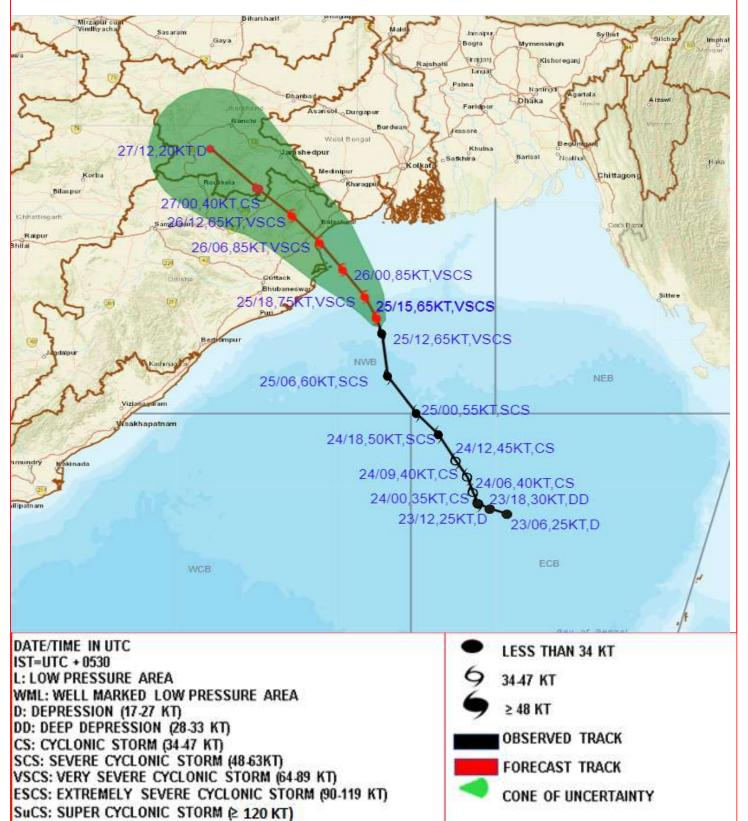




Latest imagery from Doppler Weather RADAR Paradip



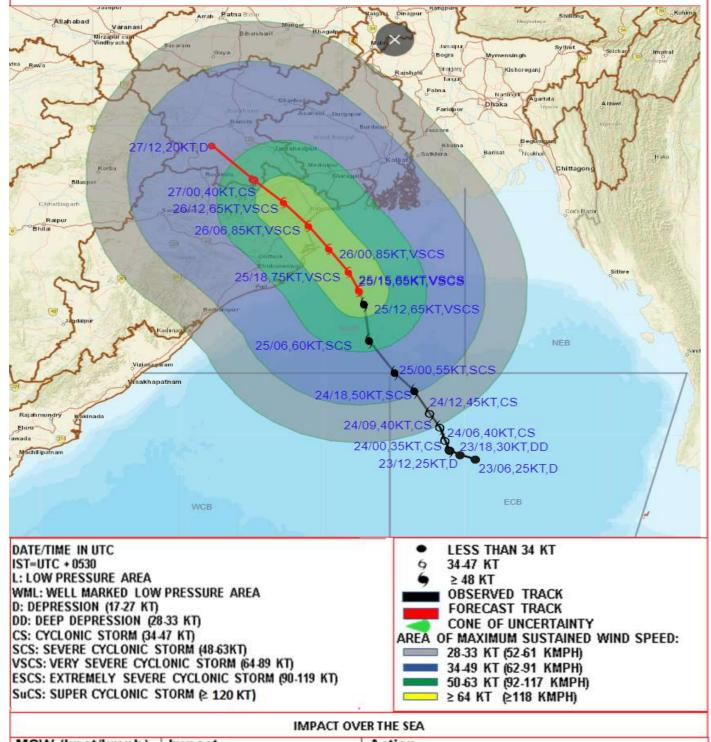
OBSERVED AND FORECAST TRACK ALONGWITH CONE OF UNCERTAINITY OF VERY SEVERE CYCLONIC STORM "YAAS" OVER NORTHWEST BAY OF BENGAL BASED ON 1500 UTC OF 25th MAY, 2021





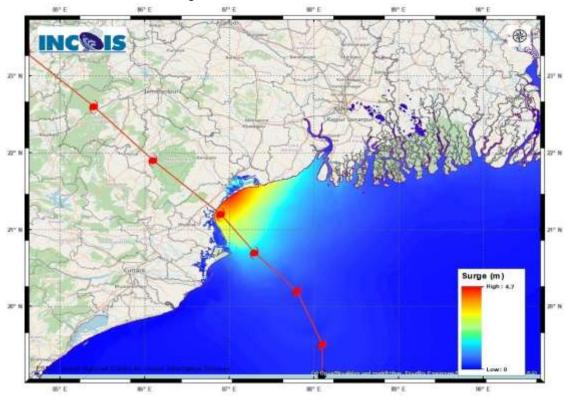
OBSERVED AND FORECAST TRACK ALONGWITH QUADRANT WIND DISTRIBUTION OF VERY SEVERE CYCLONIC STORM "YAAS" OVER NORTHWEST BAY OF BENGAL BASED ON 1500 UTC OF 25th MAY,

2021



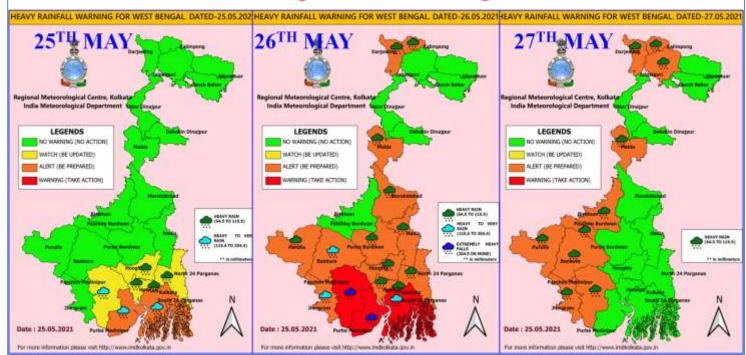
IMPACT OVER THE SEA						
MSW (knot/kmph)	Impact	Action				
28-33 (52-61)	Very rough seas	Total suspension of fishing operations				
34-49 (62-91)	High to very high seas	Total suspension of fishing operations				
50-63 (92-117)	Very high seas	Total suspension of fishing operations				
> 64 (>118)	Phenomenal	Total suspension of fishing operations				

Storm Surge Forecast around the time of Landfall:

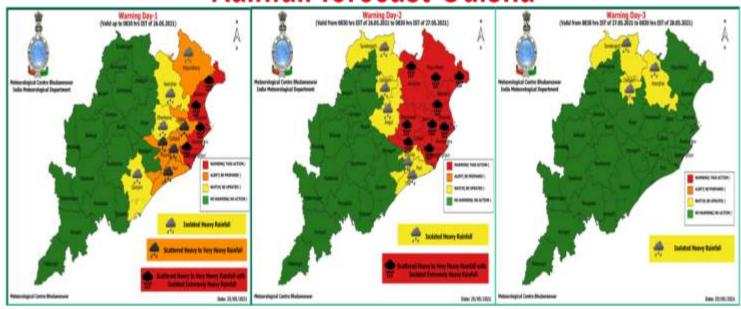


MANDAL/TALUK	DISTRICT	STATE / UNION TERRITO RY	NEAREST PLACEOF HABITATIO N	STORM SURGE (m)	EXPECTED INUNDATION EXTENT (km)
Baleshwar	Baleshwar	Odisha	Kumbhirgari	2.2-4.7	Upto 3.53
Bhadrak	Bhadrak	Odisha	Mohanpur	1.5-3.9	Upto 9.00
Jagatsinghpur	Jagatsinghapur	Odisha	Musadia	0.3-0.5	Upto 0.28
Kendraparha	Kendrapara	Odisha	Tikayat Nagar	0.2-1.7	Upto 5.47
Kanthi	Purba Medinipur	West Bengal	Safar Chata	0.5-2.9	Upto 1.50
Diamond Harbour	South 24 Parganas	West Bengal	Chakloknath	0.2-1.2	Upto 0.78
Basirhat	North 24 Parganas	West Bengal	Amlamethi	0.3-1.0	Upto 0.37
Tamluk	Purba Medinipur	West Bengal	Jamitta	0.3-1.3	Upto 0.42
Uluberiya	Haora	West Bengal	Denanchar OrphuliChar	0.3-0.5	Upto 0.42

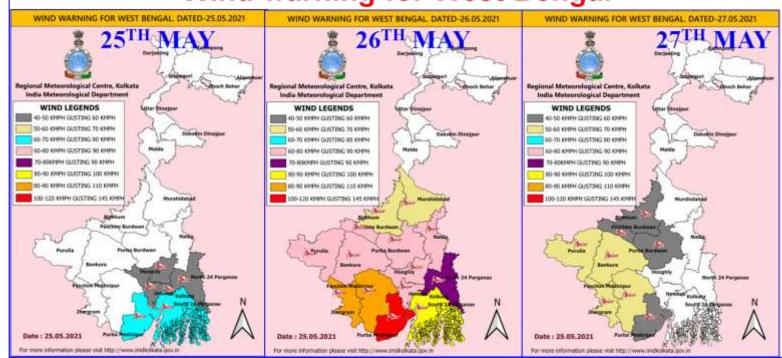
Rainfall warning for West Bengal & Sikkim



Rainfall forecast Odisha



Wind warning for West Bengal



Wind warning for Odisha

